


Aerial view of the head of Lake Pukaki, towards Mt Cook / Aoraki



Aerial view of lower Lake Wanaka and Wanaka township




Lookout view of the head of Lake Wanaka, towards Mt Aspiring National Park



Aerial view of the mouth of the Matukituki valley



The Rob Roy valley swing bridge about 10mins from Raspberry Creek parking



Typical landscape of the west Matukituki valley. Note track on opposite bank



View east along the west Matukituki valley





The upper west Matukituki valley becomes heavily vegetated






Mt Aspiring Hut, and Cascade Hut, both in upper west Matukituki valley



View up the west Matukituki valley, from the Rob Roy valley track



**Rob Roy valley** 



**Rob Roy glacier** 



Small outwash area in front of Rob Roy glacier



Matukituki valley, view east, from near Raspberry Creek parking



Cameron Flat. View north into the east Matukituki valley





Glacier Burn, a tributary to east Matukituki valley





**East Matukituki valley**